Proposed Cruiser Beginner Mountain Bike Trail and Parks, Thredbo Alpine Resort Biodiversity Development Assessment Report

Kosciuszko Thredbo Pty Ltd





DOCUMENT TRACKING

Project Name	Proposed Cruiser Beginner Mountain Bike Trail and Parks, Thredbo Alpine Resort
Project Number	2029
Project Manager	Ryan Smithers
Accredited Assessor Certification	RyanSuther
Prepared by	Ryan Smithers
Reviewed by	Frank Lemckert
Approved by	Ryan Smithers
Status	Final
Version Number	2
Last saved on	8 July 2022

This report should be cited as 'Eco Logical Australia 2022. *Proposed Cruiser Beginner Mountain Bike Trail and Parks, Thredbo Alpine Resort*. Prepared for Kosciuszko Thredbo Pty Ltd.'

ACKNOWLEDGEMENTS

This document has been prepared by Eco Logical Australia Pty Ltd with support from Kosciuszko Thredbo Pty Ltd

Disclaimer

This document may only be used for the purpose for which it was commissioned and in accordance with the contract between Eco Logical Australia Pty Ltd and Kosciuszko Thredbo Pty Ltd. The scope of services was defined in consultation with Kosciuszko Thredbo Pty Ltd, by time and budgetary constraints imposed by the client, and the availability of reports and other data on the subject area. Changes to available information, legislation and schedules are made on an ongoing basis and readers should obtain up to date information. Eco Logical Australia Pty Ltd accepts no liability or responsibility whatsoever for or in respect of any use of or reliance upon this report and its supporting material by any third party. Information provided is not intended to be a substitute for site specific assessment or legal advice in relation to any matter. Unauthorised use of this report in any form is prohibited.

Template 2.8.1

Executive Summary

Eco Logical Australia Pty Ltd was engaged by Kosciuszko Thredbo Pty Ltd to prepare a BDAR for the proposed construction of a new beginner mountain bike trail, jumps park and skills park and associated works in the Cruiser ski area and associated Cruiser Chairlift, within Thredbo Alpine Resort.

This report has been prepared to meet the requirements of the Biodiversity Assessment Method 2020 established under Section 6.7 of the NSW *Biodiversity Conservation Act 2016* (BC Act). A portion of the native vegetation within the development site is mapped on the Biodiversity Values map.

The proposed development has been located to take advantage of existing disturbed areas and minimize the required clearing. As a result, it is anticipated that the proposal will involve the clearing or further modification of only 0.06 ha of vegetation. The proposal will require the clearing of understorey and groundcovers only, and will not result in the removal of any mature trees, or any associated fauna habitats such as hollows.

The development footprint supports one Plant Community Type (PCT) PCT 645 Alpine Snow Gum shrubby open woodland at high altitudes in Kosciuszko NP, Australian Alps Bioregion in two condition states; good and low. PCT 645 does not conform to any Endangered Ecological Communities (EEC) listed under the NSW BC Act or the Commonwealth *Environment Protection and Biodiversity Conservation Act 1999* (EPBC Act).

Targeted surveys within the development site and immediate surrounds identified one threatened fauna species, *Mastacomys fuscus* (Broad-toothed Rat), as occurring within the development site. A number of other threatened fauna species are known to occur in adjoining habitats and/or have the potential to occur within the development site, such as *Petroica phoenicea* (Flame Robin). *Cyclodomorphus praealtus* (Alpine She-oak Skink) has been assumed to be present within the development site and is not a candidate Serious and Irreversible Impact (SAII) species, offsets for the species have been provided.

This BDAR outlines the measures taken to avoid, minimise and mitigate impacts to the vegetation and habitats present within the development footprint during the design, construction and operation of the development. The residual unavoidable impacts of the proposed development were calculated in accordance with the BAM by utilising the Biodiversity Assessment Method Credit Calculator. A total of two ecosystem credits and four species credits are required to offset the unavoidable impacts to the vegetation and habitats present within the development footprint.

Serious and Irreversible Impact (SAII) values have been considered as part of this assessment. The proposal will not result in any SAII.

Following consideration of the administrative guidelines for determining significance under the EPBC Act, it is concluded that the proposal is unlikely to have a significant impact on matters of National Environmental Significance (MNES) or Commonwealth land, and a referral to the Commonwealth Environment Minister is therefore not recommended.

Contents

1. Introduction	1
1.1. General description of the development site	1
1.2. Brief description of the proposal	
1.3. Development site footprint	7
1.4. Sources of information used	7
1.5. Legislative context	7
2. Landscape features	.11
3. Native Vegetation	.12
3.1. Survey Effort	.12
3.2. Native vegetation extent within the development site	.12
3.3. Plant Community Types present	.12
3.3.1. Plant Community Type selection justification	. 12
3.4. Threatened Ecological Communities	.13
3.5. Vegetation integrity assessment	
3.5.1. Vegetation zones	
3.5.2. Patch size	
3.5.3. Assessing vegetation integrity	. 13
3.6. Use of local data	.18
4. Threatened species	.19
4.1. Ecosystem credit species	.19
4.2. Species credit species	.19
4.2.1. Identification of species credit species	. 19
4.2.2. Candidate species requiring further assessment	. 19
4.2.3. Assessment of habitat constraints and vagrant species	. 20
4.3. Targeted surveys	.21
4.3.1. Species credit species included in the assessment	. 22
4.4. Identification of prescribed additional biodiversity impact entities	.22
5. Avoiding and Minimising Impacts on Biodiversity Values	.24
5.1. Locating a project to avoid and minimise impacts on biodiversity values	.24
5.1.1. Direct and indirect impacts	.24
5.1.2. Prescribed biodiversity impacts	
5.2. Designing a project to avoid and minimise impacts on biodiversity values	.24
5.2.1. Direct and indirect impacts	. 24
5.2.2. Prescribed biodiversity impacts	. 24
6. Assessment of Impacts	.25

6.1. Direct impacts	25
6.2. Change in vegetation integrity	25
6.3. Indirect impacts	25
6.4. Prescribed biodiversity impacts	25
6.5. Mitigating and managing direct and indirect impacts	29
6.6. Mitigating prescribed impacts	29
6.7. Adaptive management strategy	29
7. Impact summary	32
7.1. Serious and Irreversible Impacts (SAII)	32
7.2. Impacts requiring offsets	32
7.3. Impacts not requiring offsets	32
7.4. Areas not requiring assessment	32
7.5. Credit summary	35
8. Consistency with legislation and policy	
8.1. Commonwealth Environment Protection and Biodiversity Conservation Act 1999	36
9. Recommendations	
10. Conclusion	
11. References	

List of Figures

Figure 1: Location Map	8
Figure 2: Site Map	9
Figure 3: The proposal	10
Figure 4: Plant Community Types	16
Figure 5: Vegetation Zones and Plots	17
Figure 6: Species polygons	23
Figure 7: Indirect impact zones	26
Figure 8: Impacts requiring offset	33
Figure 9: Impacts not requiring offset	34

List of Tables

Table 1: Legislative context	7
Table 2: Landscape features	11
Table 3: Full-floristic PCT identification plots	12
Table 4: Plant Community Types	12
Table 5: Potential PCTs	13
Table 6: Threatened Ecological Communities	13
Table 7: Vegetation zones and vegetation integrity survey plots collected on the development site	13
Table 8: Zone 1 PCT 645 Good Condition	14
Table 9: Zone 2 PCT 645 Low Condition	15
Table 10: Vegetation integrity scores	18
Table 11: Predicted ecosystem credit species	19
Table 12: Candidate species credit species	20
Table 13: Justification for exclusion of candidate species credit species	20
Table 14: Targeted surveys	21
Table 15: Weather conditions	21
Table 16: Survey effort	21
Table 17: Species credit species included in the assessment	22
Table 18: Direct impacts to native vegetation	25
Table 19: Direct impacts on threatened species and threatened species habitat	25
Table 20: Change in vegetation integrity	25
Table 21: Indirect impacts	27
Table 22: Measures proposed to mitigate and manage impacts	30
Table 23: Impacts to native vegetation that require offsets	32
Table 24: Impacts on threatened species and threatened species habitat that require offsets	32
Table 25: Ecosystem credits required	35
Table 26: Species credit summary	35
Table 27: Species recorded in the plots and incidentally elsewhere within the development site	or
immediate surrounds	44
Table 28: Plot location data	46
Table 29: Vegetation integrity data (composition)	46
Table 30: Vegetation integrity data (Structure)	46
Table 31: Vegetation integrity data (Function)	46

Abbreviations

Abbreviation	Description
BAM	Biodiversity Assessment Method
BAMC	Biodiversity Assessment Method Credit Calculator
BC Act	NSW Biodiversity Conservation Act 2016
BDAR	Biodiversity Development Assessment Report
CEEC	Critically Endangered Ecological Community
DAWE	Commonwealth Department of Agriculture, Water and the Environment
DPIE	NSW Department of Planning, Industry and Environment
EEC	Endangered Ecological Community
ELA	Eco Logical Australia Pty Ltd
EP&A Act	NSW Environmental Planning and Assessment Act 1979
EPBC Act	Commonwealth Environment Protection and Biodiversity Conservation Act 1999
FM Act	NSW Fisheries Management Act 1994
GIS	Geographic Information System
GPS	Global Positioning System
IBRA	Interim Biogeographic Regionalisation for Australia
LGA	Local Government Area
NSW	New South Wales
NOW	NSW Office of Water
РСТ	Plant Community Type
SEPP	State Environmental Planning Policy
TEC	Threatened Ecological Community
VIS	Vegetation Information System

1. Introduction

This Biodiversity Development Assessment Report (BDAR) has been prepared by Ryan Smithers, an Accredited Person (BAAS17061) to apply the Biodiversity Assessment Method (BAM) under the NSW *Biodiversity Conservation Act 2016* (BC Act). All credit calculations have been undertaken using the BAM Calculator (BAMC) version 2020 in case number 33998. Consistent with the BAM, the streamlined (small area) assessment module has been used for this assessment.

Definitions of terminology used throughout this report are presented in Appendix A.

1.1. General description of the development site

The development site comprises existing ski slopes and remnant native vegetation on the edges or in the middle of the ski slopes in the Cruiser ski area, within Thredbo Alpine Resort. Much of the development site is already heavily modified in association with existing ski slopes and associated infrastructure.

This report includes two base maps, the Location Map (Figure 1) and the Site Map (Figure 2).

1.2. Brief description of the proposal

The proposed development comprises a rolling contour style track with tread width of 900 mm to suit beginner style riders which commences at the top of the Gunbarrel Chairlift top station and terminates at the bottom of the Cruiser Ski Area. The trail merges with and diverts from the existing All Mountain Trail several times enabling riders to access the existing All Mountain and Upper N4 trails at different sections along the Beginner Trail. The Beginner Trail will also provide links to the new skills and jumps parks.

The proposed trail will result in an expected average disturbance footprint of 2.5 m. The proposed works are expected to affect 0.06 ha of native vegetation, parts of which are already highly modified.

The impacts of the proposed trail can be summarized as follows:

- The clearing of shrubs and groundcovers in a 2-3 m wide corridor where the trail traverses native vegetation. The disturbance corridor is required to contain the upper and lower batters and the trail surface when the trail is traversing across moderate to steep slopes. On gentler slopes the disturbance corridor will be closer to 1.5 m. The average disturbance width is expected to be 2.5 m. The clearing will be undertaken with a mix of hand tools i.e. chainsaws and brush-cutters, and machinery i.e. mini-excavator.
- In general, it is possible to align the trail to avoid tree removal. However, there will be some areas where the removal of some saplings is likely to be unavoidable.
- Earthworks (cut and fill) to create the trail form. This will be undertaken with a mini-excavator.
- Importation of some decomposed granite for the track surface.

The proposal is further identified in Figure 3 and Photo 1 - 10.



Photo 1: The proposed trail initially follows the existing access road from the Gunbarrel Chairlift. Initially the Beginner Trail will be located on the high side of the existing All Mountain Trail, keeping riders separate until the junction with the proposed All Mountain Diversion Trail. After the junction, the Beginner Trail will merge with the existing All Mountain Trail.



Photo 2: After the Beginner Trail diverts from the Existing All Mountain Trail, it traverses existing ski runs that support a mix of exotic and native groundcovers derived from the clearing of Alpine Snow Gum shrubby open woodland. It will also briefly traverse or skirt the edges of several of the "tree islands" which remain in the Cruiser Ski Area.



Photo 3: Much of the Cruiser Ski Area, and the area traversed by the proposed trail, comprises exotic grassland.



Photo 4: After diverting from the existing All Mountain Trail at its most southerly point on the edge of Ballroom Ski Run, the trail goes into a berm on the margins of a tree island.



Photo 5: The trail then heads back north across Ballroom and Squatters Run ski runs, before traversing a narrow tree island through to Walkabout Ski Run.



Photo 6: Exotic grassland characterises Walkabout Ski Run and much of the lower parts of Cruiser Ski Area.



Photo 7: The trail includes an approximately 20 m long Link Trail to the Upper N4 trail. The Link Trail diverts before a berm on the Beginner Trail which takes advantage of disturbed area.



Photo 8: The Beginner Trail then zig zags down to the bottom of the Cruiser Ski Area skirting tree islands and traversing the exotic grassland. There is a short link to the Jumps Line and another link to the Upper N4 trail.



Photo 9: The location of the Skills Park comprises exotic grassland.



Photo 10: The location of the Jumps Park comprises exotic grassland.

1.3. Development site footprint

It is anticipated that the proposed development will result in the removal or modification of 0.06 ha of native vegetation, parts of which are already heavily modified. Approximately 0.4 ha of exotic grassland, on the ski runs, will also be disturbed in association with the proposed trail, skills and jumps parks.

The development site footprint is identified in Figure 2. The proposal is identified in Figure 3.

1.4. Sources of information used

The following data sources were reviewed as part of this report:

- BioNet Vegetation Classification
- BioNet Atlas Database
- Threatened Biodiversity Data Collection
- Additional GIS datasets including cadastre, contours, imagery and drainage.

1.5. Legislative context

Legislation relevant to the development site is outlined in Table 1.

Table 1: Legislative context

Name	Name Relevance to the project	
Commonwealth		
Environment Protection and Biodiversity Conservation Act 1999	Matters of national Environmental Significance (MNES) have been identified on or near the development site. This report assesses impacts to MNES and concludes that the development is unlikely to have a significant impact on MNES.	Appendix D
State		
Environmental Planning and Assessment Act 1979	The proposed development requires consent and is to be assessed under Part 4 of the EP&A Act. The EP&A Act places a duty on the determining authority to adequately address a range of environmental matters including the maintenance of biodiversity and the likely impact to threatened species, populations and communities.	-
Biodiversity Conservation Act 2016	The proposed development involves clearing of vegetation identified as high conservation value on the Biodiversity Values Land Map and thus requires submission of a Biodiversity Development Assessment Report.	-
Environmental Planning Ins	struments	
Precincts - Regional SEPP 2021	State Environmental Planning Policy (Precincts—Regional) 2021 (Precincts-Regional SEPP) facilitates a planning framework for Special Activation Precincts (Precinct/s) in regional NSW, streamlining planning processes and guiding the delivery of the precincts. The Precincts-Regional SEPP identifies the Minister for Planning as the determining authority for development within the NSW Alpine Resorts. Precincts-Regional SEPP requires the Minister for Planning to refer for comment any development application in the Alpine Resorts to the Director General of the NSW Department of Environment and Climate Change (DECC).	-
Snowy River Shire Local Environment Plan 2013	The subject site is zoned C1 National Parks and Nature Reserves under the Snowy River Shire Local Environment Plan 2013.	-

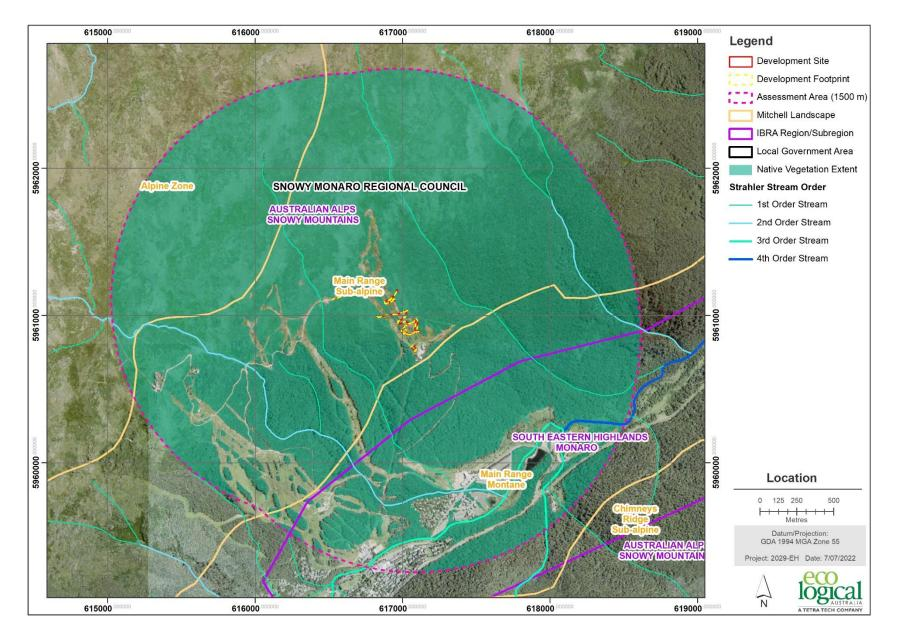


Figure 1: Location Map

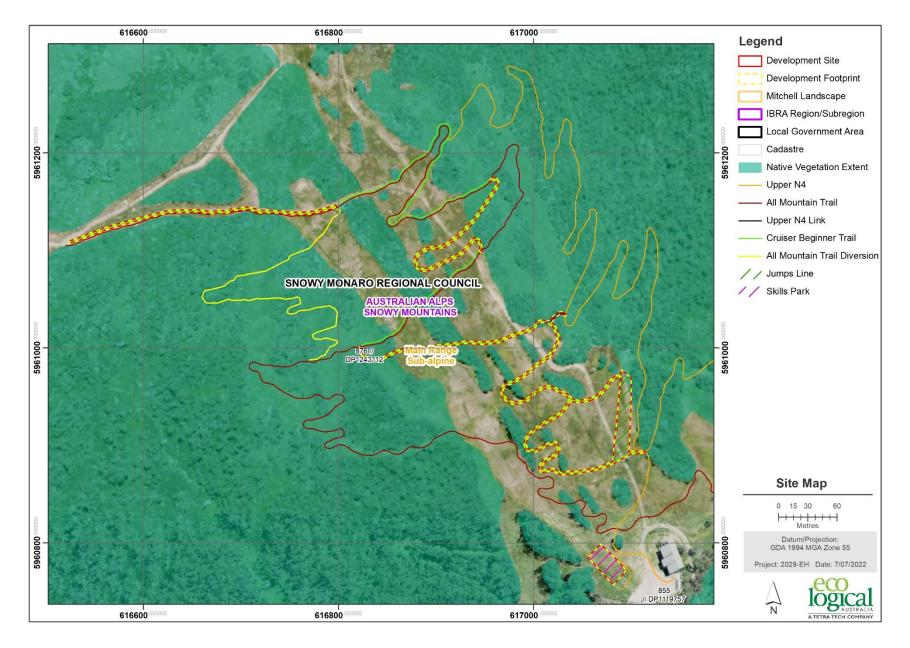


Figure 2: Site Map

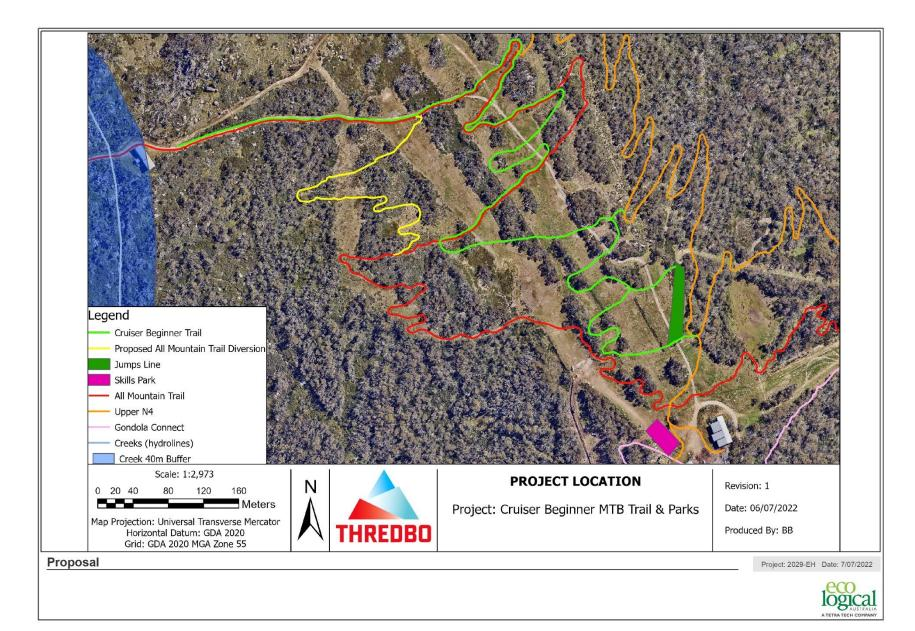


Figure 3: The proposal

2. Landscape features

The site-based method was applied for this assessment. As such, the assessment area is the 1,500 m buffer surrounding the outside edge of the development footprint.

The landscape features considered for this assessment are presented in Table 2, Figure 1 and Figure 2.

Table 2: Landscape features

Landscape feature	Development Site	Assessment Area	Data source
IBRA Region(s)	Australian Alps	Australian Alps	Interim Biogeographic Regionalisation for Australia, Version 7
IBRA subregion(s)	Snowy Mountains	Snowy Mountains	Interim Biogeographic Regionalisation for Australia, Version 7
Rivers and streams	Minor unmapped watercourses that are tributaries of Merritts Creek.	Minor unmapped watercourses that are tributaries of Merritts Creek	NSW LPI Waterway mapping
Estuaries and wetlands	No	No	NSW directory of important wetlands
Connectivity of different areas of habitat	The development site is connected to vast areas of native vegetation.	No	Aerial imagery
Geological features of significance and soil hazard features	The rock outcropping in the development site is very typical of the locality and not of any particular geological significance.	No	Site observation
Areas of Outstanding Biodiversity Value	No	No	Register of Declared Areas of Outstanding Biodiversity Value (DPIE 2020)
NSW (Mitchell) Landscapes	Main Range Subalpine	-	NSW (Mitchell) Landscapes - version 3.1 (DPIE 2016)
Percent (%) native vegetation extent	88	There are no substantial differences between the mapped vegetation extent and the aerial imagery	Calculated using aerial imagery and ArcGIS software

3. Native Vegetation

3.1. Survey Effort

Vegetation survey was undertaken within the development site by Ryan Smithers on 27 April 2022 (Figure 4).

One full-floristic vegetation plot was surveyed to identify Plant Community Types (PCTs) and Threatened Ecological Communities (TECs) on the development site (Table 3). One vegetation integrity survey plot was undertaken on the development site to assess the composition, structure and function components of each vegetation zone in accordance with the BAM. A second full-floristic and vegetation integrity plot that had been collected nearby by ELA for the Cruiser Blue project (ELA 2022) was used in the assessment.

All field data collected at full-floristic and vegetation integrity plots is included in Appendix B and Appendix C.

Table 3: Full-floristic PCT identification plots

PCT ID	PCT Name	Number of plots surveyed	
645	Alpine Snow Gum shrubby open woodland at high altitudes in Kosciuszko	2	
	NP, Australian Alps Bioregion		

3.2. Native vegetation extent within the development site

There are no substantial differences between the extent of native vegetation within the development site as identified in recent aerial imagery and that identified during the vegetation survey.

3.3. Plant Community Types present

One PCT was identified within the development site as shown in Table 3. Further detail with respect to the PCTs identified within the development site is presented in Table 4, and their distribution identified in Figure 4.

Area within the Vegetation Vegetation Percent PCT ID PCT Name development Class Formation cleared site (ha) 645 Alpine Snow Gum shrubby open woodland at high Subalpine Grassy 0.06 5 altitudes in Kosciuszko NP, Australian Alps Bioregion Woodlands Woodland

Table 4: Plant Community Types

3.3.1. Plant Community Type selection justification

In determining the PCTs for the development site, various attributes were considered in combination to assign vegetation to the best fit PCT. Attributes included dominant species in each stratum and relative abundance, community composition, soils and landscape position. Reference was made to the PCT descriptions in the BioNet Vegetation Classification. There are only a small number of PCTs in the alpine and sub-alpine so there are very few PCT options, as shown in Table 5.

Table 5: Potential PCTs

Selected PCT ID	PCT Name	Other PCT options
645	Alpine Snow Gum shrubby open woodland at high altitudes in Kosciuszko NP, Australian Alps Bioregion	644

3.4. Threatened Ecological Communities

PCT 645 does not comprise any TEC which is listed on the BC Act or EPBC Act, as identified in Table 6.

Table 6: Threatened Ecological Communities

РСТ -		BC Act			EPBC Act	
ID	Listing Name status		Area (ha)	Listing status	Name	Area (ha)
645	Not listed	-	-	Not listed	-	-

3.5. Vegetation integrity assessment

3.5.1. Vegetation zones

Two vegetation zones were identified within the development site or immediate surrounds based on the broad condition states of PCT 645, as shown in Figure 5. A total of two vegetation integrity survey plots were collected within the development site or immediate surrounds, which is consistent with the BAM (Table 7). Descriptions of vegetation zones are provided in Table 8 and Table 9.

3.5.2. Patch size

Patch size was calculated using available vegetation mapping for all patches of intact native vegetation on and adjoining the development site. Patch size was assigned to one of four classes (<5 ha, 5-24 ha, 25-100 ha or \geq 100 ha). A patch size \geq 100 ha was determined for the development site.

3.5.3. Assessing vegetation integrity

A vegetation integrity assessment using the BAM Calculator (BAMC) was undertaken and the results are outlined in Table 10.

Vegetation Zone	РСТ ID	PCT Name	Condition	Area (ha)	Patch Size	Vegetation Integrity Survey Plots required	Vegetation Integrity Survey Plots collected
1	645	Alpine Snow Gum shrubby open woodland at high altitudes in Kosciuszko NP, Australian Alps Bioregion	Good	0.04	101	1	1
2	645	Alpine Snow Gum shrubby open woodland at high altitudes in Kosciuszko NP, Australian Alps Bioregion	Low	0.02	101	1	1
			Total	0.06	101	2	2

Table 7: Vegetation zones and vegetation integrity survey plots collected on the development site

645 - Alpine Snow G	645 - Alpine Snow Gum shrubby open woodland at high altitudes in Kosciuszko NP, Australian Alps Bioregion						
Vegetation formation	Grassy Woodlands						
Vegetation Class	Subalpine Woodlands	Subalpine Woodlands					
Conservation status	Widespread and well conserved. Not listed	as a TEC on the BC Act or E	PBC Act				
Description	This community is common in the locality but highly variable. It is poorly described by the current PCTs and associated benchmarks which don't well describe the variety of vegetation communities covered by PCT 645 and the variation in composition and structure values within "benchmark" occurrences.						
Characteristic canopy trees	Eucalyptus niphophila.						
Characteristic mid-storey	Grevillea australis, Ozothamnus cupressoides, Prostanthera cuneata, Nematolepis ovatifolia, Ozothamnus secundiflorus, Ozothamnus alpinus, Olearia phlogopappa, Orites lancifolius, Oxylobium ellipticum.						
Characteristic groundcovers	Acaena spp., Asperula gunnii, Carex brevico Polystichum proliferum, Senecio gunnii.	ulmis, Lycopodium fastigiatu	ım, Pimelea alpina, Poa fawcettiae,				
Mean native richness	13						
Exotic species / HTW cover	Acetosella vulgaris, Agrostis capillaris						
Condition	Good						
Variation and disturbance	PCT 645 is in good condition within the zor comprises narrow tree islands.	e, however is floristically de	epauperate in in places given it				
No. sites sampled	1						
Threatened flora species	-						
Fauna habitats	Broad-toothed Rat and Flame Robin.						
Composition	Structure	Function	Vegetation Integrity Score				
29.8	80.3	51.3	49.7				

Table 8: Zone 1 PCT 645 Good Condition



645 - Alpine Snow Gum shrubby open woodland at high altitudes in Kosciuszko NP, Australian Alps Bioregion						
Vegetation formation	Grassy Woodlands					
Vegetation Class	Subalpine Woodlands					
Conservation status	Widespread and well conserved. Not lis	ted as a TEC on the BC Act or El	PBC Act			
Description	This community is common in the locality but highly variable. It is poorly described by the current PCTs and associated benchmarks which don't well describe the variety of vegetation communities covered by PCT 645 and the variation in composition and structure values within "benchmark" occurrences.					
Characteristic canopy trees	Eucalyptus niphophila.					
Characteristic mid-storey	Grevillea australis, Ozothamnus cupressoides, Prostanthera cuneata, Nematolepis ovatifolia, Ozothamnus secundiflorus, Ozothamnus alpinus, Olearia phlogopappa, Orites lancifolius, Oxylobium ellipticum.					
Characteristic groundcovers	Acaena novae-zelandiae, Asperula gunnii, Carex breviculmis, Lycopodium fastigiatum, Pimelea alpina, Poa fawcettiae, Polystichum proliferum, Senecio gunnii.					
Mean native richness	33					
Exotic species / HTW cover	Acetosella vulgaris, Agrostis capillaris					
Condition	Low					
Variation and disturbance	PCT 645 is in low condition within the ze and pruning for ski slopes management grass cover.		0 0			
No. sites sampled	1					
Threatened flora species	-					
Fauna habitats	Broad-toothed Rat and Flame Robin.					
Composition	Structure	Function	Vegetation Integrity Score			
65.1	79.5	15.4	43.1			

Table 9: Zone 2 PCT 645 Low Condition



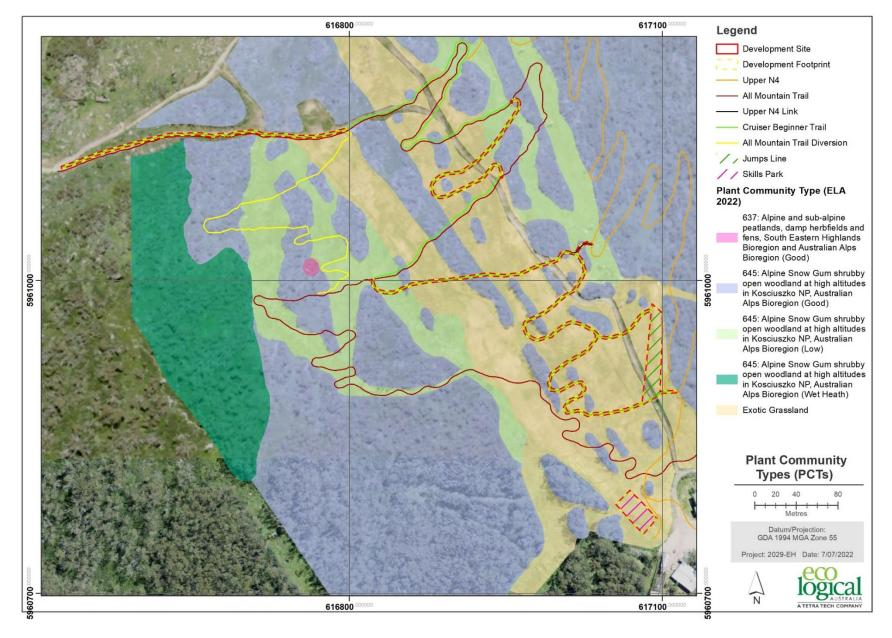


Figure 4: Plant Community Types

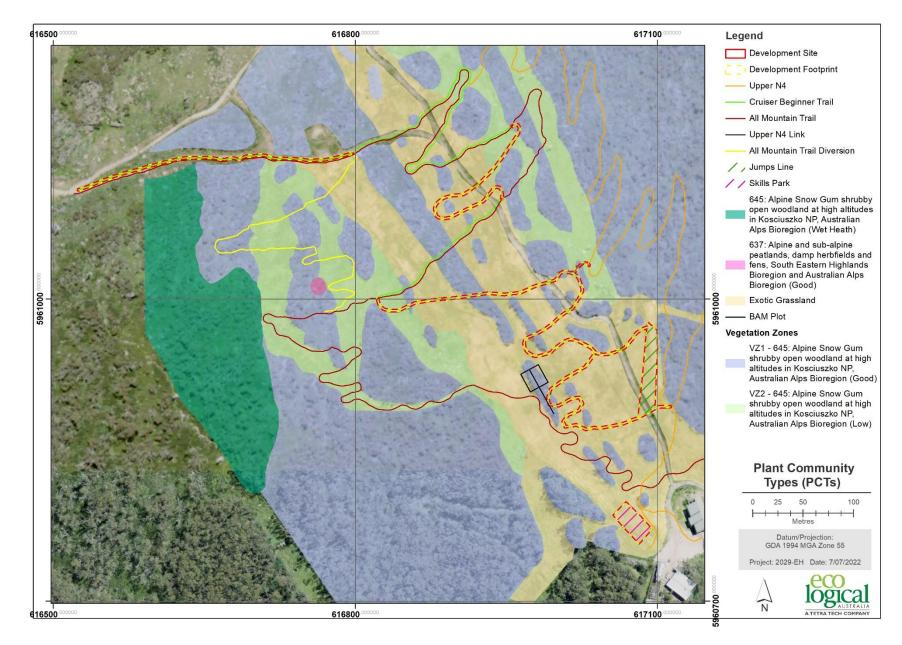


Figure 5: Vegetation Zones and Plots

Veg Zone	PCT ID	Condition	Area (ha)	Composition Condition Score	Structure Condition Score	Function Condition Score	Presence of Hollow bearing trees	Current vegetation integrity score
1	645	Good	0.04	29.8	80.3	51.35	No	49.7
2	645	Low	0.02	65.1	79.5	15.4	No	43.1

Table 10: Vegetation integrity scores

3.6. Use of local data

Use of local data instead of benchmark integrity scores is not proposed.

4. Threatened species

4.1. Ecosystem credit species

Ecosystem credit species predicted to occur within the development site are generated by the BAMC following the input of VI data and the PCTs identified within Chapter 3. Ecosystem credit species predicted to occur at the development site, their associated habitat constraints, geographic limitations and sensitivity to gain class are included in Table 11.

Species	Common Name	Habitat Constraints	Geographic limitations	Sensitivity to gain class	NSW listing status	EPBC Listing status
Artamus cyanopterus cyanopterus	Dusky Woodswallow	-	-	Moderate	Vulnerable	Not Listed
Callocephalon fimbriatum (foraging)	Gang-gang Cockatoo	-	-	Moderate	Vulnerable	Not Listed
Daphoenositta chrysoptera	Varied Sittella	-	-	Moderate	Vulnerable	Not Listed
Falsistrellus tasmaniensis	Eastern False Pipistrelle	-	-	High	Vulnerable	Not Listed
Hieraaetus morphnoides (Foraging)	Little Eagle	-	-	Moderate	Vulnerable	Not Listed
Hirundapus caudacutus	White-throated Needletail	-	-	High	Not Listed	Vulnerable
Petroica boodang	Scarlet Robin	-	-	Moderate	Vulnerable	Not Listed
Petroica phoenicea	Flame Robin	-	-	Moderate	Vulnerable	Not Listed

Table 11: Predicted ecosystem credit species

4.2. Species credit species

4.2.1. Identification of species credit species

Species credit species that require further assessment within the development site (i.e. candidate species), their associated habitat constraints, geographic limitations and sensitivity to gain class are included in Table 12. Four additional species credit species were added as candidate species, *Liopholis guthega* (Guthega Skink), *Mastacomys fuscus* (Broad-toothed Rat), *Cyclodomorphus praealtus* (Alpine She-oak Skink), and *Ranunculus anemoneus* (Anemone Buttercup), as they have been detected in similar habitats nearby.

4.2.2. Candidate species requiring further assessment

Two species credit species required further assessment following site survey to assess the condition of the development site and the presence of microhabitats; Broad-toothed Rat and Alpine She-oak Skink.

Species	Common Name	Habitat Constraints	Geographic limitations	Sensitivity to gain class	NSW listing status	EPBC Listing status
Liopholis guthega	Guthega Skink	Granite substrate and decomposing granite soils		High	Endangered	Endangered
Cyclodomorphus praealtus	Alpine She-oak Skink	-	-	High	Endangered	Endangered
Mastacomys fuscus	Broad-toothed Rat	-	-	High	Vulnerable	Vulnerable
Pseudophryne corroboree	Southern Corroboree Frog	NA/Swamps Within 200 m of high montane and sub-alpine bog or ephemeral pool environments	above 1000 m asl	Very High	Critically Endangered	Critically Endangered
Ranunculus anemoneus	Anemone Buttercup	Treeless vegetation above 1000 m in altitude	Above 1400 m	High	Vulnerable	Vulnerable

Table 12: Candidate species credit species

4.2.3. Assessment of habitat constraints and vagrant species

Justification for the exclusion of other candidate species credit species is provided in Table 13.

Species	Common Name	NSW listing status	EPBC Listing status	Sensitivity to gain class	Justification for exclusion of species
Liopholis guthega	Guthega Skink	Endangered	Endangered	High	The nearest records of the Guthega Skink are approximately 1.6 km to the west, in the Ramshead Range. The species has not been detected nearby, despite considerable survey effort by the author over that last decade in and around the Cruiser area.
Pseudophryne corroboree	Southern Corroboree Frog	Critically Endangered	Critically Endangered	Very High	The Southern Corroboree Frog is limited to sphagnum bogs of the northern Snowy Mountains, in a strip from the Maragle Range in the northwest, through Mt Jagungal to Smiggin Holes in the south. Its range is entirely within Kosciuszko National Park. This species is all but extinct in the wild. It is no longer present at its former southern limit at Smiggin Holes. It is considered highly unlikely that it would occur within the development site and it was not detected there opportunistically.
Ranunculus anemoneus	Anemone Buttercup	Vulnerable	Vulnerable	High	The species was not detected within the development site despite targeted surveys.

Table 13: Justification for exclusion of candidate species credit species

4.3. Targeted surveys

The streamlined assessment method only requires targeted surveys for candidate SAII species. The development site does not meet the habitat constraints of any of the candidate species credit species that are candidate SAII species. One species credit species, the Broad-toothed Rat, was incidentally recorded within the development site or immediate surrounds and was added as candidate species.

Targeted surveys for relevant threatened species known from locality the were undertaken within the development site and immediate surrounds on the dates outlined in Table 14. Weather conditions during the targeted surveys are outlined in Table 15 and survey effort is outlined in Table 16.

Date	Surveyors	Target species
27 April 2022	Ryan Smithers	Broad-toothed Rat and Anemone Buttercup

Table 15: Weather conditions

Date	Rainfall (mm)	Minimum temperature 0 ^c	Maximum temperature 0 ^c
27 April 2022	-	9	10

Table 16: Survey effort

Method	Habitat (ha)	Stratification units	Total effort	Target species
Targeted searches	Approx. 0.2 ha	Suitable habitats within and immediately surrounding the development site	2 person hours	Broad-toothed Rat
Targeted threatened flora searches	Approx. 0.2 ha	Suitable habitats within and immediately surrounding the development site	2 person hours	Anemone Buttercup

The characteristic scats of the Broad-toothed Rat were scattered in low densities throughout the development site and surrounds, as they are in suitable habitats throughout much of the locality.

The Guthega Skink was not detected within the development site or immediate surrounds during the field assessment. The nearest records of the Guthega Skink are approximately 1.6 km to the west, in the Ramshead Range. It is considered unlikely that the species would occur within the development site, given that the species has not been detected nearby, despite considerable survey effort by the author over that last decade in and around the Cruiser area.

Targeted surveys were not undertaken for the Southern Corroboree Frog given the absence of suitable habitats for the species, including suitable bog breeding habitat. The extant populations of this species are currently well known and heavily monitored.

The Alpine She-oak Skink was assumed to be present given the presence of potentially suitable habitat and the species' cryptic nature.

Following completion of field surveys, the species credit species included in the assessment are outlined in Table 17.

Species	Common Name	Species presence	Geographic limitations	Habitat (ha) / count	Biodiversity Risk Weighting
Mastacomys fuscus	Broad-toothed Rat	Yes	-	0.1	2
Cyclodomorphus praealtus	Alpine She-oak Skink	Assumed present	-	0.1	2

Table 17: Species credit species included in the assessment

4.3.1. Species credit species included in the assessment

Two species credit species, the Broad-toothed Rat and Alpine She-oak Skink, have been included in the assessment as the proposed development will impact on habitat for these species. All areas of native vegetation within the development site were considered to comprise habitat for these species. Species polygons for the Broad-toothed Rat and Alpine She-oak Skink are included as Figure 6.

4.4. Identification of prescribed additional biodiversity impact entities

The proposed development does not include any prescribed additional biodiversity impact entities.

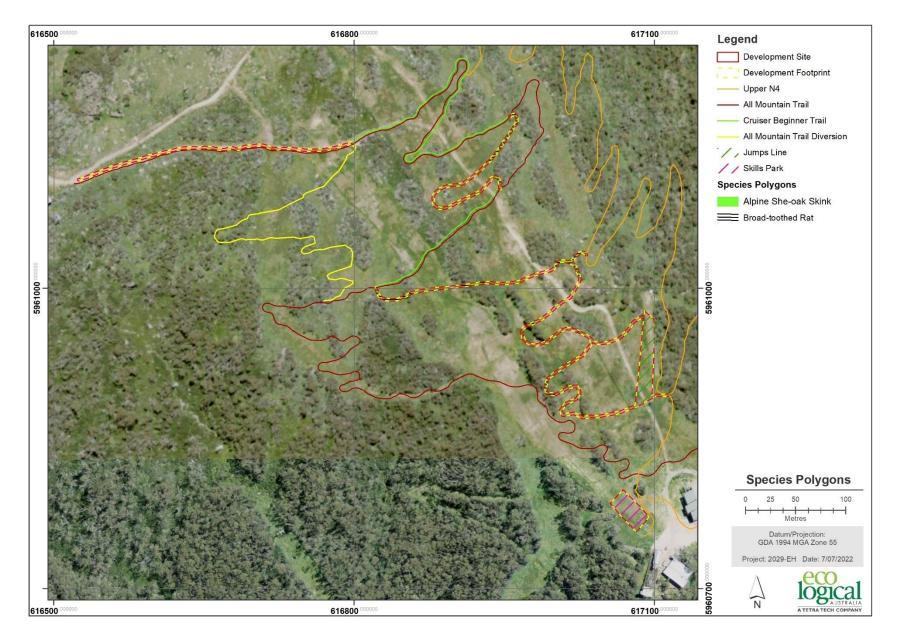


Figure 6: Species polygons

5. Avoiding and Minimising Impacts on Biodiversity Values

5.1. Locating a project to avoid and minimise impacts on biodiversity values

5.1.1. Direct and indirect impacts

The proposal has been designed to avoid and minimise direct and indirect impacts. In particular, this has involved:

- Locating the proposed trail, jump, and skills parks predominately in disturbed areas.
- Minimising the disturbance footprint associated with construction.
- Changing the location of the trail to minimise impacts on less disturbed native vegetation.
- Designing and constructing the trail to avoid the need for mature tree removal.
- Using low impact construction methods.
- Undertaking post construction rehabilitation.

5.1.2. Prescribed biodiversity impacts

The proposal does not involve any prescribed biodiversity impacts.

5.2. Designing a project to avoid and minimise impacts on biodiversity values

5.2.1. Direct and indirect impacts

The proposal has been designed to avoid and minimise direct and indirect impacts on biodiversity values as described in Section 5.1.1.

5.2.2. Prescribed biodiversity impacts

Prescribed biodiversity impacts have been avoided and minimised by incorporating the design features identified in Section 5.1.1.

6. Assessment of Impacts

6.1. Direct impacts

The direct impacts of the development on:

- Native vegetation are outlined in Table 18.
- Threatened species and threatened species habitat is outlined in Table 19.
- Prescribed biodiversity impacts is outlined in Section 6.4.

Table 18: Direct impacts to native vegetation

PCT ID	PCT Name	BC Act listing	EPBC Act listing	Direct impact (ha)
645	Alpine Snow Gum shrubby open woodland at high altitudes in Kosciuszko NP, Australian Alps	Not listed	Not Listed	0.06
	Bioregion			

Table 19: Direct impacts on threatened species and threatened species habitat

Species	Common Name	Direct impact number of individuals / habitat (ha)	BC Act listing status	EPBC Act Listing status
Mastacomys fuscus	Broad-toothed Rat	0.06 ha	Vulnerable	Vulnerable
Cyclodomorphus praealtus	Alpine She-oak Skink	0.06 ha	Endangered	Endangered

6.2. Change in vegetation integrity

The change in vegetation integrity as a result of the development is outlined in Table 20.

Veg Zone	PCT ID	Condition	Area (ha)	Current vegetation integrity score	Future vegetation integrity score	Change in vegetation integrity
1	645	Good	0.04	49.7	0	-49.7
2	645	Poor	0.02	43.1	0	-43.1

Table 20: Change in vegetation integrity

6.3. Indirect impacts

The indirect impacts of the development are outlined in Table 21. Given the nature of the proposed development, and the proposed mitigation measures, indirect impacts (in the form of increased light and wind penetration) are only anticipated to extend a maximum of 5 m into vegetation surrounding the proposed development site. Indirect impact zones are shown on Figure 7.

6.4. Prescribed biodiversity impacts

The proposal does not involve any prescribed biodiversity impact.

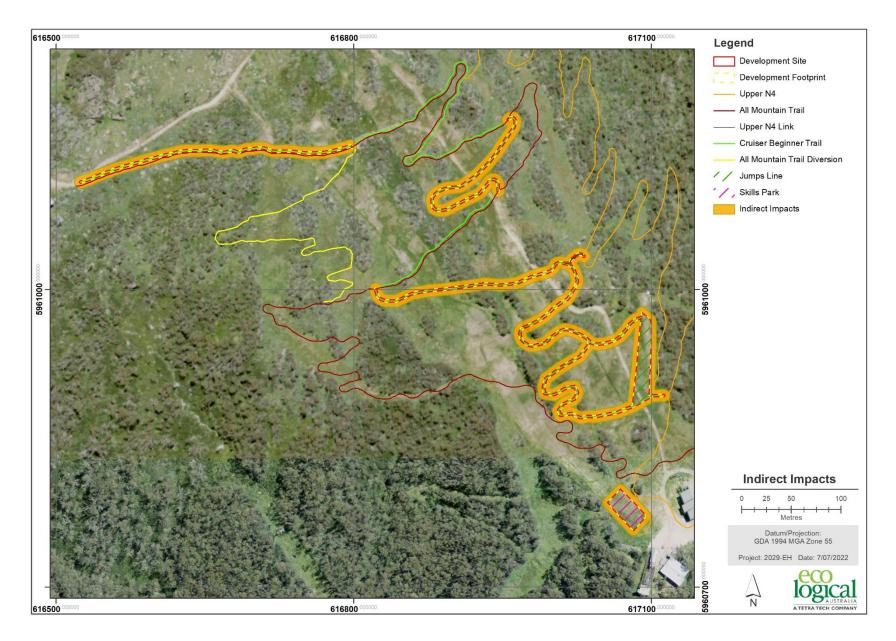


Figure 7: Indirect impact zones

Table 21: Indirect impacts

Indirect impact	Project phase	Nature	Extent	Frequency	Duration	Timing
Sedimentation and contaminated and/or nutrient rich run-off	Construction and post construction	Minor potential for sedimentation during and immediately post- construction. However, the proposed sediment control measures have been effective during the many other similar developments that have been undertaken within the alpine resorts in recent years.	Minor	During and after any heavy rainfall	12 month maximum	Intermittently during and post construction phase
Noise, dust or light spill	Construction	Minor during construction.	Minor	Intermittently during construction phase	During construction	Intermittently during construction phase
Inadvertent impacts on adjacent habitat or vegetation	Construction	Minor. The construction methods used at Thredbo have been effective at preventing impacts on adjacent vegetation during the many other similar developments that have been undertaken in recent years.	Minor	Not expected, but possible	During construction	Not expected
Transport of weeds and pathogens from the site to adjacent vegetation	Construction	Not expected. The development site includes and abuts areas that are already heavily modified and which support weeds which are common within the Thredbo Resort area and elsewhere within the NSW Alps. The proposal will include post construction rehabilitation and weed control.	Not expected	Not expected, but possible	Not expected	Not expected
Vehicle strike	Construction	Minor. It is considered unlikely that the proposal will include vehicle strike impacts. Vehicles will be travelling at very slow speeds within the development site and the noise and vibration associated with vehicle movements is expected to deter any fauna within or adjoining the development site from the path of any vehicles.	Not expected	Not expected, but possible	During construction	Not expected
Trampling of threatened flora species	Construction	Minor. There are no threatened flora species within the development site.	Minor	Not expected	During construction	Not expected
Rubbish dumping	Construction	Not expected. Construction materials will be removed from the site regularly and no rubbish will be dumped or otherwise left to pollute the surrounding environment.	Not expected	Not expected	Not expected	Not expected
Wood collection	Construction	Not expected.	Not expected	Not expected	Not expected	Not expected

Indirect impact	Project phase	Nature	Extent	Frequency	Duration	Timing
Bush rock removal and disturbance	Construction	Minor. A relatively small amount of rock will be removed as part of the development. No additional indirect impacts are expected.	Minor	Intermittently during construction phase	During construction	Intermittently during construction phase
Increase in predatory species populations	Construction and post construction	Not expected. The proposed development occurs on the edge of an already disturbed area and will not increase the populations of predatory species such as foxes and cats.	Not expected	Not expected	Not expected	Not expected
Increase in pest animal populations	Construction and post construction	Not expected.	Not expected	Not expected	Not expected	Not expected
Increased risk of fire	Construction	Minor potential for increased risk of fire during construction.	Minor	Intermittently during construction phase	During construction	Intermittently during construction phase
Disturbance to specialist breeding and foraging habitat, e.g. beach nesting for shorebirds	Construction and post construction	Not expected as none as none are known to be present.	Not expected	Not expected	Not expected	Not expected

6.5. Mitigating and managing direct and indirect impacts

Measures proposed to mitigate and manage impacts at the development site before, during and after construction are outlined in Table 22.

6.6. Mitigating prescribed impacts

The development does not have any prescribed biodiversity impacts.

6.7. Adaptive management strategy

This section is required for those impacts that are infrequent, cumulative or difficult to predict. Impacts associated with the proposed development have been considered extensively and addressed in Section 5 and Section 6. Further consideration of infrequent, cumulative or difficult to predict impacts is not considered to be necessary.

Table 22: Measures proposed to mitigate and manage impacts

Measure	Risk before mitigation	Risk after mitigation	Action	Outcome	Timing	Responsibility
Displacement of resident fauna	Medium	Low	If any active wombat burrows are detected in close proximity to the trail alignment during the construction phase, then the trail should be realigned to avoid the burrow	Fauna within the disturbance footprint should move and thus any injury to fauna species during construction should be avoided	During construction	Thredbo
Timing works to avoid critical life cycle events such as breeding or nursing	Low	Low	None proposed.	NA	NA	NA
Instigating clearing protocols including pre- clearing surveys, daily surveys and staged clearing, the presence of a trained ecologist or licensed wildlife handler during clearing events	Low	Low	None proposed.	NA	NA	NA
Clearing protocols that identify vegetation to be retained, prevent inadvertent damage and reduce soil disturbance; for example, removal of native vegetation by chainsaw, rather than heavy machinery, is preferable in situations where partial clearing is proposed	Medium	Low	Identify with flagging tape the trail alignment where it encroaches upon relatively undisturbed native vegetation, prior to construction	Risk of disturbance beyond proposed disturbance corridor is reduced	Prior to construction	Thredbo
Sediment barriers or sedimentation ponds to control the quality of water released from the site into the receiving environment	Medium	Low	Sediment control measures as necessary such as fencing and hay bales	Risk of sedimentation of water quality impacts substantially reduced	During and post- construction	Thredbo
Noise barriers or daily/seasonal timing of construction and operational activities to reduce impacts of noise	Low	Low	Restrict work to daylight hours	Noise impacts mitigated	During construction	Thredbo
Light shields or daily/seasonal timing of construction and operational activities to reduce impacts of light spill	Low	Low	Restrict work to daylight hours	Light impacts mitigated	During construction	Thredbo
Adaptive dust monitoring programs to control air quality	Low	Low	None proposed	NA	NA	NA

Measure	Risk before Risk after Measure Mitigation		Outcome	Timing	Responsibility	
Programming construction activities to avoid impacts; for example, timing construction activities for when migratory species are absent from the site, or when particular species known to or likely to use the habitat on the site are not breeding or nesting	Low	Low	None proposed	NA	NA	NA
Temporary fencing to protect significant environmental features such as riparian zones	Low	Low	The trail alignment will be delineated with flagging tape where it encroaches upon relatively undisturbed native vegetation	Protection of vegetation and habitats beyond the disturbance footprint	Prior to and during construction	Thredbo
Hygiene protocols to prevent the spread of weeds or pathogens between infected areas and uninfected areas	Medium	Low	Any machinery or vehicles involved with the proposed works that are not owned by Thredbo will be washed down to remove all soil and vegetative matter before entering the site to limit spread of weeds and disease such as <i>Phytophthora cinnamomi</i>	Risk of weed or pathogen spread substantially reduced	Prior to and during construction	Thredbo
Staff training and site briefing to communicate environmental features to be protected and measures to be implemented	Medium	Low	Brief all workers as to limit of disturbance footprint and other environmental safeguards	Risk of disturbance beyond proposed disturbance corridor is reduced	Prior to and during construction as necessary	Thredbo
Making provision for the ecological restoration, rehabilitation and/or ongoing maintenance of retained native vegetation habitat on or adjacent to the development footprint	Medium	Low	Post construction rehabilitation consistent with standard Thredbo rehabilitation strategies	Post construction vegetation within the development footprint with high medium-term recovery potential	Immediately post construction	Thredbo
Monitoring	Low	Low	None proposed	NA	NA	NA

7. Impact summary

Following implementation of the BAM and the BAMC, the following impacts have been determined.

7.1. Serious and Irreversible Impacts (SAII)

The development does not have any Serious and Irreversible Impacts (SAII).

7.2. Impacts requiring offsets

The impacts of the development requiring offset for native vegetation are outlined in Table 23 and shown on Figure 8. The impacts of the development requiring offset for species credit species and their habitats are outlined in Table 24 and on Figure 8.

Vegetation Zone	PCT ID	PCT Name	Vegetation Class	Vegetation Formation	Direct impact (ha)
1	645	Alpine Snow Gum shrubby open woodland at high altitudes in Kosciuszko NP, Australian Alps Bioregion	Subalpine Woodlands	Grassy Woodlands	0.04
2	645	Alpine Snow Gum shrubby open woodland at high altitudes in Kosciuszko NP, Australian Alps Bioregion	Subalpine Woodlands	Grassy Woodlands	0.02

Table 23: Impacts to native vegetation that require offsets

Table 24: Impacts on threatened species and threatened species habitat that require offsets

Species	Common Name	Direct impact number of individuals / habitat (ha)	BC Act listing status	EPBC Act Listing status
Mastacomys fuscus	Broad-toothed Rat	0.06	Vulnerable	Vulnerable
Cyclodomorphus praealtus	Alpine She-oak Skink	0.06	Endangered	Endangered

7.3. Impacts not requiring offsets

All the impacts of the development on native vegetation and on the Broad-toothed Rat and Alpine Sheoak Skink require offsets. The impacts of the proposed development on non-native vegetation do not require offsets. Those impacts that do not require offsets are those parts of the development site that comprise exotic grassland or existing roads, trails and bare areas, as shown in Figure 9.

7.4. Areas not requiring assessment

No parts of the proposed development do not require assessment.

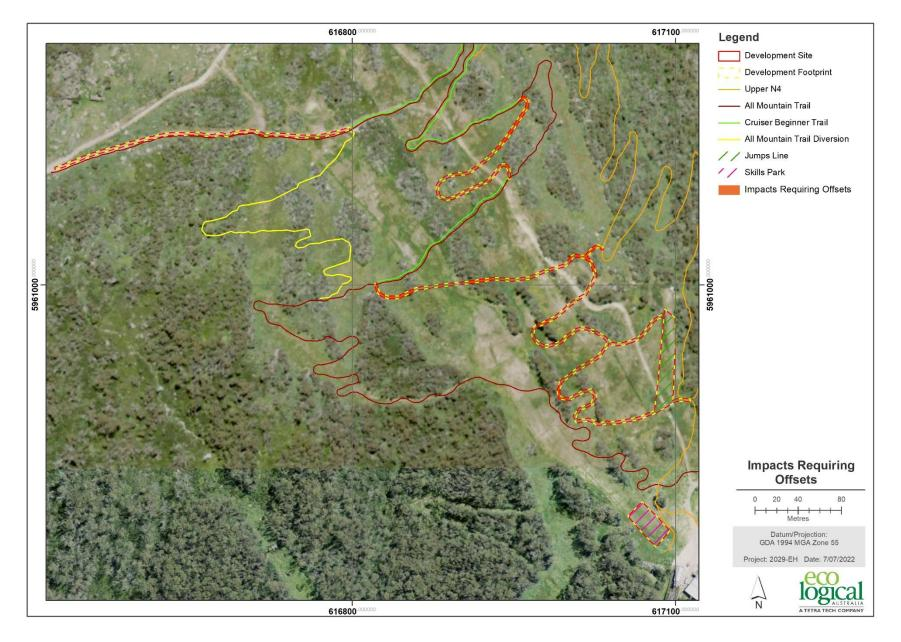


Figure 8: Impacts requiring offset

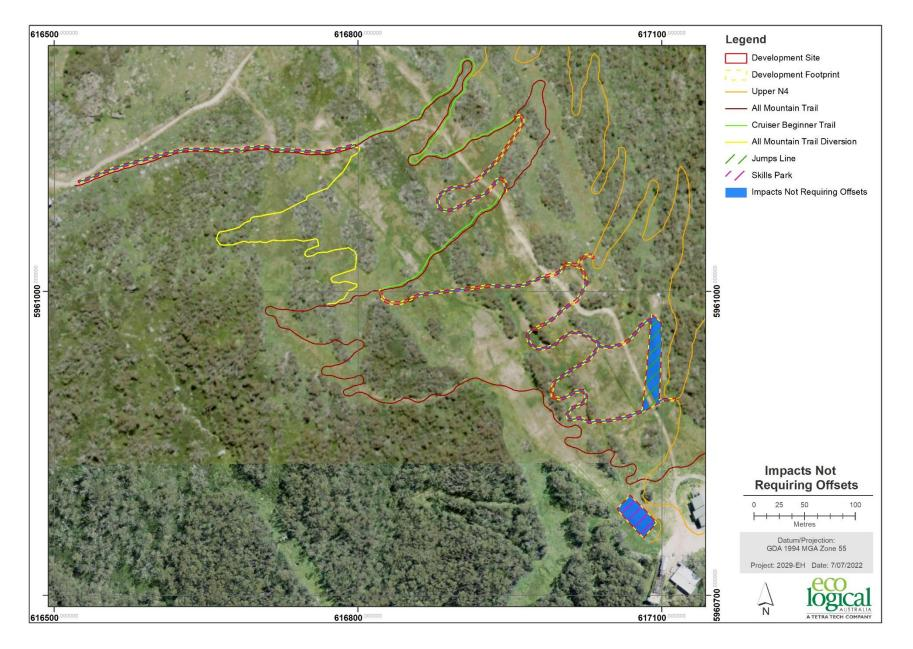


Figure 9: Impacts not requiring offset

7.5. Credit summary

The number of ecosystem credits required for the development are outlined in Table 25.

The number of species credits required for the development are outlined in Table 26.

A biodiversity credit report is included in Appendix F.

Table 25: Ecosystem credits required

Vegetation Zone	PCT ID	PCT Name	Condition	Credit Class	Direct impact (ha)	Credits required
1	645	Alpine Snow Gum shrubby open woodland at high altitudes in Kosciuszko NP, Australian Alps Bioregion	Good	Grassy Woodlands	0.04	1
2	645	Alpine Snow Gum shrubby open woodland at high altitudes in Kosciuszko NP, Australian Alps Bioregion	Low	Grassy Woodlands	0.02	1

Table 26: Species credit summary

Species	Common Name	Direct impact number of individuals / habitat (ha)	Credits required
Mastacomys fuscus	Broad-toothed Rat	0.06 ha	2
Cyclodomorphus praealtus	Alpine She-oak Skink	0.06 ha	2

8. Consistency with legislation and policy

8.1. Commonwealth Environment Protection and Biodiversity Conservation Act 1999

An impact assessment under the EPBC Act was undertaken on MNES known to occur within the development footprint or immediate surrounds or with potential to occur there. These MNES were:

- Alpine She-oak Skink
- Broad-toothed Rat.

The outcome of this assessment was that it is highly unlikely that the development would significantly impact on those MNES assessed (Appendix D).

A referral to the Commonwealth under the EPBC Act is not recommended.

9. Recommendations

To further ameliorate the potential impacts of the proposed development and to improve environmental outcomes, the following recommendations for impact mitigation and amelioration are suggested as modifications to the proposal and/or as conditions of consent.

• The mitigation measures identified in Table 22 should be incorporated into the proposal.

10. Conclusion

Eco Logical Australia Pty Ltd was engaged by Kosciuszko Thredbo Pty Ltd to prepare a BDAR for the proposed construction of a new beginner mountain bike trail, jumps park and skills park and associated works in the Cruiser ski area and associated Cruiser Chairlift, within Thredbo Alpine Resort.

This report has been prepared to meet the requirements of the BAM 2020 established under Section 6.7 of the BC Act.

This BDAR outlines the measures taken to avoid, minimise and mitigate impacts to the vegetation and habitats present within the development footprint during the design, construction and operation of the development. The residual unavoidable impacts of the proposed development were calculated in accordance with the BAM by utilising the BAMC. The BAMC calculated that a total of two ecosystem credits and four species credits are required to offset the unavoidable impacts to the vegetation and fauna habitats present within the development footprint.

SAII values have been considered as part of this assessment. The proposal will not result in any SAII.

Following consideration of the administrative guidelines for determining significance under the EPBC Act, it is concluded that the proposal is unlikely to have a significant impact on MNES or Commonwealth land, and a referral to the Commonwealth Environment Minister is therefore not recommended.

11. References

Cogger, H.G. 1996. Reptiles and Amphibians of Australia, Reed Books, Sydney

Costermans, L. 1994. *Native Trees and Shrubs of South-Eastern Australia*, Lansdowne Publishing, Sydney.

Costins, C., Gray, M., Totterdell, C., and Wimbush, D. 2000. *Kosciuszko Alpine Flora*. CSIRO Publishing, Melbourne.

Cropper, S.C. 1993. *Management of Endangered Plants*, CSIRO Publishing, Melbourne.

Department of Environment. 2013. *Significant Impact Guidelines 1.1 - Matters of National Environmental Significance*. Australian Government, Canberra.

Department of Environment, Land, Water and Planning. 2016. *National Recovery Plan for the Mountain Pygmy-possum Burramys parvus*. Australian Government, Canberra.

Ecology Australia. 2002. Kosciuszko Resorts Vegetation Assessment. A report for Planning NSW.

Eco Logical Australia. 2022. *Biodiversity Development Assessment Report - Proposed Cruiser Blue Trail, Thredbo Alpine Resort*. Prepared for Kosciuszko Thredbo Pty Ltd

Gellie, N.J.H. 2006. Native vegetation of the southern forests: South-east Highlands, Australian Alps, South-west Slopes and South-east Corner bioregions. *Cunninghamia 9, 219-254*.

Green, K. 2002. Selective predation on the broad-toothed rat, *Mastacomys fuscus* (Rodentia: Muridae), by the introduced red fox, *Vulpes vulpes* (Carnivora: Canidae), in the Snowy Mountains, Australia. *Austral Ecology 27, 353–359*.

NGH Environmental 2007. *Rehabilitation Guidelines for the Resort Areas of Kosciuszko National Park*. A report for Parks and Wildlife Division. Department of Environment and Climate Change NSW.

McDougall, K.L. & Walsh, N.G. 2007. Treeless vegetation of the Australian Alps. Cunninghamia 10, 1-57.

NSW Department of Environment and Conservation (DEC). 2006. Kosciuszko National Park Plan of Management.

NSW National Parks and Wildlife Service 2001a. Approved Recovery Plan for the Threatened Alpine Flora Anemone Buttercup (Ranunculus anemoneus), Feldmark Grass (Erythranthera pumila), Raleigh Sedge (Carex raleighii) & Shining Cudweed (Euchiton nitidulus). NSW NPWS, Hurstville NSW.

NSW National Parks and Wildlife Service. 2001b. *Approved Recovery Plan for the Southern Corroboree Frog Pseudophryne corroboree*. NSW National Parks and Wildlife Service Hurstville.

NSW National Parks and Wildlife Service. 2002. *Approved Recovery Plan for the Mountain Pygmy Possum Burramys parvus*. NSW National Parks and Wildlife Service Hurstville.

NSW Office of Environment and Heritage (OEH). 2018. Perisher Wallaby Grass (Rytidosperma vickeryae) Kosciuszko National Park 2017. NSW Office of Environment and Heritage Sydney.

NSW Scientific Committee. 2005. Final Determination to list Montane Peatlands and Swamps of the New England Tableland, NSW North Coast, Sydney Basin, South East Corner, South Eastern Highlands and Australia Alps area as an endangered ecological community.

Sato, C.F., Wood, J.T., Schroder, M., Green, K., Michael, D.R. and Lindenmayer, D. B. 2013. The impacts of ski resorts on reptiles: a natural experiment. *Animal Conservation. Doi: 10.111/acv.12095*.

Sato C.F., Wood J.T., Schroder M., Green, K., Michael, D.R., Osborne, W.S. and Lindenmayer, D.B. 2014. An experiment to test key hypotheses of the drivers of reptile distribution in subalpine ski resorts. *Journal of Applied Ecology 51, 13-22.*

Sato, C.F., Schroder, M., Green, K., Michael, D.R., Osborne, W.S. and Lindenmayer, D.B. 2014. Managing ski resorts to improve biodiversity conservation: Australian reptiles as a case study. *Ecological Management and Restoration* 15(2).

Strahan, R. 1995. *The Australian Museum Complete Book of Australian Mammals*, Cornstalk Publishing, Sydney.

Threatened Species Scientific Committee. 2009. *Listing Advice for the Alpine Sphagnum Bogs and Associated Fens Endangered Ecological Community*.

Appendix A - Definitions

The following terminology has been used throughout this report for the purposes of describing the impacts of the proposal in the context of a biodiversity assessment in accordance with the NSW Biodiversity Assessment Method 2020. This terminology may or may not align with other technical documents associated with the proposed development.

Terminology	Definition
Biodiversity credit report	The report produced by the Credit Calculator that sets out the number and class of biodiversity credits required to offset the remaining adverse impacts on biodiversity values at a development site, or on land to be biodiversity certified, or that sets out the number and class of biodiversity credits that are created at a biodiversity stewardship site.
BioNet Atlas	The BioNet Atlas (formerly known as the NSW Wildlife Atlas) is the OEH database of flora and fauna records. The Atlas contains records of plants, mammals, birds, reptiles, amphibians, some fungi, some invertebrates (such as insects and snails) and some fish.
Broad condition state	Areas of the same PCT that are in relatively homogenous condition. Broad condition is used for stratifying areas of the same PCT into a vegetation zone for the purpose of determining the vegetation integrity score.
Connectivity	The measure of the degree to which an area(s) of native vegetation is linked with other areas of vegetation.
Credit Calculator	The computer program that provides decision support to assessors and proponents by applying the BAM, and which calculates the number and class of biodiversity credits required to offset the impacts of a development or created at a biodiversity stewardship site.
Development	Has the same meaning as development at section 4 of the EP&A Act, or an activity in Part 5 of the EP&A Act. It also includes development as defined in section 115T of the EP&A Act.
Development footprint	The area of land that is directly impacted on by a proposed development, including access roads, and areas used to store construction materials.
Development site	An area of land that is subject to a proposed development that is under the EP&A Act.
Ecosystem credits	A measurement of the value of EECs, CEECs and threatened species habitat for species that can be reliably predicted to occur with a PCT. Ecosystem credits measure the loss in biodiversity values at a development site and the gain in biodiversity values at a biodiversity stewardship site.
Extent of occurrence (EOO)	Measures the spatial spread of a taxon to determine the degree to which risks from threatening factors could impact an entire population, and is not intended to be an estimate of the amount of occupied or potential habitat.
High threat exotic plant cover	Plant cover composed of vascular plants not native to Australia that if not controlled will invade and outcompete native plant species.
Hollow bearing tree	A living or dead tree that has at least one hollow. A tree is considered to contain a hollow if: (a) the entrance can be seen; (b) the minimum entrance width is at least 5 cm; (c) the hollow appears to have depth (i.e. you cannot see solid wood beyond the entrance); (d) the hollow is at least 1 m above the ground. Trees must be examined from all angles.
Important wetland	A wetland that is listed in the Directory of Important Wetlands of Australia (DIWA) and SEPP 14 Coastal Wetlands.
Linear shaped development	Development that is generally narrow in width and extends across the landscape for a distance greater than 3.5 kilometres in length.
Local population	The population that occurs in the study area. In cases where multiple populations occur in the study area or a population occupies part of the study area, impacts on each subpopulation must be assessed separately.
Local wetland	Any wetland that is not identified as an important wetland (refer to definition of Important wetland).

Terminology	Definition
NSW (Mitchell) landscape	Landscapes with relatively homogeneous geomorphology, soils and broad vegetation types, mapped at a scale of 1:250,000.
Multiple fragmentation impact development	Developments such as wind farms and coal seam gas extraction that require multiple extraction points (wells) or turbines and a network of associated development including roads, tracks, gathering systems/flow lines, transmission lines.
Operational Manual	The Operational Manual published from time to time by DPIE, which is a guide to assist assessors when using the BAM.
Patch size	An area of intact native vegetation that: a) occurs on the development site or biodiversity stewardship site, and b) includes native vegetation that has a gap of less than 100 m from the next area of native vegetation (or ≤30 m for non-woody ecosystems). Patch size may extend onto adjoining land that is not part of the development site or stewardship site.
Proponent	A person who intends to apply for consent to carry out development or for approval for an activity.
Reference sites	The relatively unmodified sites that are assessed to obtain local benchmark information when benchmarks in the Vegetation Benchmarks Database are too broad or otherwise incorrect for the PCT and/or local situation. Benchmarks can also be obtained from published sources.
Regeneration	The proportion of over-storey species characteristic of the PCT that are naturally regenerating and have a diameter at breast height <5 cm within a vegetation zone.
Residual impact	An impact on biodiversity values after all reasonable measures have been taken to avoid, minimise or mitigate the impacts of development. Under the BAM, an offset requirement is determined for the remaining impacts on biodiversity values.
Retirement of credits	The purchase and retirement of biodiversity credits from an already-established biobank site or a biodiversity stewardship agreement.
Riparian buffer	Riparian buffers applied to water bodies in accordance with the BAM.
Sensitive biodiversity values land map	Development within an area identified on the map requires assessment using the BAM.
Site attributes	The matters assessed to determine vegetation integrity. They include: native plant species richness, native over-storey cover, native mid-storey cover, native ground cover (grasses), native ground cover (shrubs), native ground cover (other), exotic plant cover (as a percentage of total ground and mid-storey cover), number of trees with hollows, proportion of over-storey species occurring as regeneration, and total length of fallen logs.
Site-based development	A development other than a linear shaped development, or a multiple fragmentation impact development.
Species credits	The class of biodiversity credits created or required for the impact on threatened species that cannot be reliably predicted to use an area of land based on habitat surrogates. Species that require species credits are listed in the Threatened Biodiversity Data Collection.
Subject land	Is land to which the BAM is applied in Stage 1 to assess the biodiversity values of the land. It includes land that may be a development site, clearing site, proposed for biodiversity certification or land that is proposed for a biodiversity stewardship agreement.
Threatened Biodiversity Data Collection	Part of the BioNet database, published by DPIE and accessible from the BioNet website.
Threatened species	Critically Endangered, Endangered or Vulnerable threatened species as defined by Schedule 1 of the BC Act, or any additional threatened species listed under Part 13 of the EPBC Act as Critically Endangered, Endangered or Vulnerable.

Terminology	Definition
Vegetation Benchmarks Database	A database of benchmarks for vegetation classes and some PCTs. The Vegetation Benchmarks Database is published by OEH and is part of the BioNet Vegetation Classification.
Vegetation zone	A relatively homogenous area of native vegetation on a development site, land to be biodiversity certified or a biodiversity stewardship site that is the same PCT and broad condition state.
Wetland	An area of land that is wet by surface water or ground water, or both, for long enough periods that the plants and animals in it are adapted to, and depend on, moist conditions for at least part of their life cycle. Wetlands may exhibit wet and dry phases and may be wet permanently, cyclically or intermittently with fresh, brackish or saline water.
Woody native vegetation	Native vegetation that contains an over-storey and/or mid-storey that predominantly consists of trees and/or shrubs.

Appendix B - Vegetation Floristic Plot Data

Table 27: Species recorded in the plots and incidentally elsewhere within the development site or immediate surrounds.

Family	Species	Common Name	Listing	Exotic	High	Growth Form Group		Plot 1			Plot 2	
			Status		Threat Weed		Stratum & Layer	Cover	Abundance	Stratum & Layer	Cover	Abundance
Rosaceae	Acaena sp.	Sheep's Burr	-			Forb (FG)	g	0.1	5	g	2	50
Polygonaceae	Acetosella vulgaris	Sheep Sorrel	-	Yes	Yes	-				g	0.1	100
Apiaceae	Aciphylla simplicifolia	Mountain Aciphyll	-			Forb (FG)				g	0.1	2
Poaceae	Agrostis capillaris	Browntop Bent	-	Yes	Yes	-	g	0.5	100	g	0.1	20
Rubiaceae	Asperula gunnii	Mountain Woodruff	-			Forb (FG)	g	0.2	20	g	0.1	20
Myrtaceae	Baeckea gunniana	Alpine Baeckea	-			Shrub (SG)				m	1	5
Fabaceae (Faboideae)	Bossiaea foliosa	Leafy Bossiaea	-			Shrub (SG)	m	35	20			
Cyperaceae	Carex breviculmis		-			Grass & grasslike (GG)				g	0.1	50
Cyperaceae	Carex inversa	Knob Sedge	-			Grass & grasslike (GG)				g	0.1	20
Asteraceae	Celmisia pugioniformis		-			Forb (FG)				g	1	100
Poaceae	Chionochloa frigida	Robust Wallaby Grass	-			Grass & grasslike (GG)		0		g	6	50
Asteraceae	Coronidium scorpioides	Button Everlasting	-			Forb (FG)				g	3	500
Asteraceae	Craspedia aurantia		-			Forb (FG)				g	0.1	20
Poaceae	Dactylis glomerata	Cocksfoot	-	Yes			g	.02	50			
Poaceae	Deyeuxia crassiuscula		-			Grass & grasslike (GG)				g	0.1	20
Restionaceae	Empodisma minus		-			Grass & grasslike (GG)				g	2	100
Ericaceae	Epacris paludosa	Swamp Heath	-			Shrub (SG)				m	1	5
Myrtaceae	Eucalyptus niphophila		-			Tree (TG)	u	55	20	m	3	20

Family	Species	Common Name			Growth Form Group		Plot 1			Plot 2		
			Status		Threat Weed		Stratum & Layer	Cover	Abundance	Stratum & Layer	Cover	Abundance
Geraniaceae	Geranium potentilloides var. potentilloides		-			Forb (FG)	g	0.1	5			
Haloragaceae	Gonocarpus montanus		-			Forb (FG)				m	6	50
Asteraceae	Olearia phlogopappa		-			Shrub (SG)	m	10	20	g	3	100
Fabaceae (Faboideae)	Oxylobium ellipticum	Common Shaggy Pea	-			Shrub (SG)				g	8	100
Asteraceae	Ozothamnus secundiflorus	Cascade Everlasting	-			Shrub (SG)	m	15	20	m	15	10
Thymelaeaceae	Pimelea alpina		-			Shrub (SG)				g	0.1	20
Thymelaeaceae	Pimelea ligustrina subsp. ciliata						m	0.3	5			
Poaceae	Poa ensiformis	Purple-sheathed Tussock-grass	-			Grass & grasslike (GG)	g	15	500			
Poaceae	Poa fawcettiae	Smooth Blue Snowgrass	-			Grass & grasslike (GG)	g	15	500	g	20	100 0
Dryopteridaceae	Polystichum proliferum	Mother Shield Fern	-			Fern (EG)				g	0.2	20
Lamiaceae	Prostanthera cuneata	Alpine Mint-bush	-			Shrub (SG)				g	0.1	10
Asteraceae	Senecio gunnii		-			Forb (FG)				g	0.1	5
Sphagnaceae	Sphagnum cristatum		-			-				g	0.1	2
Caryophyllaceae	Stellaria pungens	Prickly Starwort	-			Forb (FG)	g	0.2	20			
Winteraceae	Tasmannia xerophila subsp. xerophila	Alpine Pepperbush	-			Shrub (SG)	g	0.1	1	g	0.1	1

Appendix C - Vegetation Integrity Plot Data

Plot no.	РСТ	Condition	Easting	Northing	Bearing
1	645	Good	616973	5960929	90
2	645	Low	616811	5961599	150

Table 28: Plot location data

Table 29: Vegetation integrity data (composition)

Composition (number of species)							
Plot	Tree	Shrub	Grass	Forb	Fern	Other	
1	1	5	2	5	0	0	
2	1	5	4	11	0	0	

Table 30: Vegetation integrity data (Structure)

Structure (Total cover)							
Plot	Tree	Shrub	Grass	Forb	Fern	Other	
1	55	60.8	30	0.7	0	0	
2	0.5	38	45.4	9.1	0	0	

Table 31: Vegetation integrity data (Function)

	Function										
Plot	Large Trees	Hollow trees	Litter Cover	Length Fallen Logs	Tree Stem 5-9	Tree Stem 10-1 9	Tree Stem 20-29	Tree Stem 30-49	Tree Stem 50-79	Tree Regen	High Threat Weed Cover
1	0	0	50	30	1	1	1	1	0	1	0.5
2	0	0	7	0	0	0	0	0	0	1	1.5

Appendix D - EPBC Act Significant Impact Criteria

The EPBC Act Administrative Guidelines on Significance (DoE 2013) set out 'Significant Impact Criteria' that are to be used to assist in determining whether a proposed action is likely to have a significant impact on matters of national environmental significance. Matters listed under the EPBC Act as being of national environmental significance include:

- Listed threatened species and ecological communities
- Listed migratory species
- Wetlands of International Importance
- The Commonwealth marine environment
- World Heritage properties
- National Heritage places
- Nuclear actions
- Great Barrier Reef.

Specific 'Significant Impact Criteria' are provided for each matter of national environmental significance except for threatened species and ecological communities in which case separate criteria are provided for species listed as endangered and vulnerable under the EPBC Act.

The Commonwealth listed species which are known or considered to have the potential to occur within the study area are the:

- Alpine She-oak Skink
- Broad-toothed Rat.

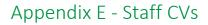
The relevant Significant Impact Criteria have been applied to determine the significance of impacts associated with the proposal.

Matters to be considered	Impact
Any environmental impact on a World Heritage Property or National Heritage Places	No. The proposed action does not impact on a World Heritage Property or a National Heritage Place - (listed natural: Australian Alpine National Parks and Reserves; nominated historic: Snowy Mountains Scheme NSW).
Any environmental impact on Wetlands of International Importance	No. The proposal will not affect any part of a wetland of international importance.
	Yes. The study area does provide potential habitat for the following Commonwealth listed endangered species: Alpine She-oak Skink.
	The significant impact criteria for endangered species are discussed below:
	a. lead to a long-term decrease in the size a population of a species.
Any impact on Commonwealth Listed Critically Endangered or Endangered Species;	The impacts associated with the proposed action will result in the removal of only a very small area (0.06 ha) of potential habitat for the Alpine She-oak Skink. It is considered highly unlikely that the proposed works would result in injury or death of any Alpine She-oak Skink individuals as the disturbances associated with the proposed works are likely to temporarily deter any individuals from using the locations where works are being undertaken, and there is adequate alternative habitat available for individuals to use. Under these circumstances, it is considered highly unlikely that the proposed action will lead to a long-term decrease in the size of the Alpine She-oak Skink population.
	b. reduce the area of occupancy of the species.
	The proposed action will be limited to the removal of a very small (0.06 ha) amount of vegetation in the context of the extent of this resource in the locality and is highly unlikely to affect any key

Matters to be considered	Impact
	habitat resources for the Alpine She-oak Skink; nor affect its ability to access habitats within or beyond the development site.
	Under these circumstances, the proposed action is highly unlikely to reduce the area of occupancy of the local population of the Alpine She-oak Skink.
	c. fragment an existing population into two or more populations
	The proposed action will be limited to the removal of a very small (0.06 ha) amount of vegetation and rocks in the context of the extent of these resources in the locality and is highly unlikely to affect any key habitat resources for the Alpine She-oak Skink; nor affect its ability to access habitats within or beyond the development site.
	Under these circumstances, the proposed action will not fragment an existing population of the Alpine She-oak Skink into two or more populations.
	d. adversely affect habitat critical to the survival of a species
	No habitat within the development site is considered likely to be critical to the survival of the Alpine She-oak Skink. There are thousands of hectares of similar habitats in the alpine and subalpine zones of the Australian alps, including elsewhere within the Thredbo Resort area. There is sufficient retained habitat such that individuals can continue to survive.
	e. disrupt the breeding cycle of a population
	It is possible although unlikely that the Alpine She-oak Skink may breed within the development site. However, any local population of these species is highly unlikely to be limited to the development site, which represents only a very small proportion of the potential habitat available to the species in the locality and so breeding can proceed as normal in the other available areas.
	Under these circumstances, it is highly unlikely that the proposed action would disrupt the breeding cycle of a population of the Alpine She-oak Skink.
	f. modify, destroy, remove or isolate or decrease the availability or quality of habitat to the extent that the species is likely to decline
	The proposed action will modify a very small area of potential habitat for the Alpine She-oak Skink, but this area is unlikely to be important to these species in the context of the extent of potential habitat in the locality.
	Under these circumstances it is highly unlikely that the proposed action would modify- destroy- remove or isolate or decrease the availability or quality of habitat to the extent that the Alpine She-oak Skink is likely to decline.
	g. result in invasive species that are harmful to an endangered species becoming established in the endangered or critically endangered species' habitat
	The proposed action is unlikely to result in invasive species that are harmful becoming established in potential habitat of the Alpine She-oak Skink. Species such as cats or foxes are already present in the landscape and are subject to control programs within the resort.
	h. introduce disease that may cause the species to decline
	The proposed action is unlikely to introduce disease that may cause the Alpine She-oak Skink to decline.
	i. interfere substantially with the recovery of the species.
	As the proposed action is not considered to decrease or fragment any existing populations the recovery of the Alpine She-oak Skink is unlikely to be adversely impacted.
	Yes. The study area provides known habitat for one Commonwealth listed vulnerable species: the Broad-toothed Rat.
Any impact on	The significant impact criteria in terms of the vulnerable species are discussed below:
Commonwealth Listed Vulnerable Species;	 a. lead to a long-term decrease in the size of an important population of a species. Whilst the proposed action will affect some known Broad-toothed Rat habitat, it will affect only a very small amount (0.06 ha) of the potential habitat for the species in the immediate area. As such, the proposed works are unlikely to adversely affect a significant proportion of the home range of one or more Broad-toothed Rat individuals and will not result in habitat fragmentation

Matters to be considered	Impact
	which could isolate individuals or a population of the Broad-toothed Rat. The noise and vibration associated with the proposed works is likely to temporarily deter any Broad-toothed Rat individuals that may be near the affected areas. As such, it is unlikely that any individuals would be killed during the implementation of the proposed action.
	b. reduce the area of occupancy of an important population It is highly likely that the Broad-toothed Rat will continue to occur within the development site after the implementation of the proposed action. The species continues to be locally common in the Thredbo Resort Area where there have been many similar and larger developments over many decades. As such, the proposed action is highly unlikely to reduce the area of occupancy of the Broad-toothed Rat.
	c. fragment an existing important population into two or more populations The proposed action will not fragment an existing important population of the Broad-toothed Rat into two or more populations. The local population of the Broad-toothed Rat extends beyond the development site and the Thredbo Resort Area.
	d. adversely affect habitat critical to the survival of a species No habitat within the development site is considered to be critical to the survival of the Broad- toothed Rat.
	e. disrupt the breeding cycle of an important population The proposed action and affected area is too small to disrupt the breeding cycle of a population of the Broad-toothed Rat.
	f. modify, destroy, remove or isolate or decrease the availability or quality of habitat to the extent that the species is likely to decline
	The proposed action will not modify, destroy, remove or isolate or decrease the availability or quality of habitat to the extent that the Broad-toothed Rat is likely to decline as the habitat to be affected is very small in the context of the available habitat within the Thredbo Resort Area and the proposal will not cause any additional fragmentation of habitat or barriers to movement.
	g. result in invasive species that are harmful to a vulnerable species becoming established in the vulnerable species' habitat
	The proposed action will not result in invasive species that are harmful becoming established in habitat for the Broad-toothed Rat. Invasive species, including foxes and cats, are already present.
	h. introduce disease that may cause the species to decline
	The proposed action is unlikely to introduce disease that may cause the Broad-toothed Rat to decline.
	 i. interferes substantially with the recovery of the species. Whilst there have been documented declines in some Broad-toothed Rat populations within the Snowy Mountains, these declines have been attributed to factors such as major bushfire events and early snow thaws, and not impacts of the nature of those proposed. The local population of the Broad-toothed Rat appears to continue to be relatively large on the basis of the abundance of the species scat throughout the Thredbo Resort Area- including within the village, and in areas that have been subject to the sorts of activities proposed. As such, it is considered highly unlikely that proposed action will substantially interfere with the recovery of the Broad-toothed Rat.
Any impact on a Commonwealth Endangered Ecological Community	No endangered ecological communities occur within the development site.
Any environmental impact on Commonwealth Listed Migratory Species;	No. The proposed action will not have any adverse impacts on any listed migratory species.
Does any part of the Proposal involve a Nuclear Action;	No. The project does not include a Nuclear Action.

Matters to be considered	Impact
Any environmental impact on a Commonwealth Marine Area;	No. There are no Commonwealth Marine Areas within the study area.
In addition- any direct or indirect impact on Commonwealth lands	No. The project does not directly or indirectly affect Commonwealth land.





CURRICULUM VITAE

Ryan Smithers

SENIOR ECOLOGIST

QUALIFICATIONS

BEnvSc (Land Resources Management)- University of Wollongong with 1st Class Honours 1995. Accredited BBAM- FBA- and BAM Assessor Alpine Ecology Course Australian Alpine Institute and La Trobe University Senior First Aid- St. Johns Ambulance.

Ryan brings to ELA more than 20 years' experience in natural resource management (21 years as a consultant- and 3 years with Sydney Catchment Authority as a Catchment Protection Officer). He has extensive practical experience in flora and fauna surveying- fire-fighting- planning and land management throughout southern NSW and has undertaken numerous flora and fauna surveys-biodiversity plans- environmental impact assessments- vegetation management plans- fire management plans and weed management plans.

Ryan has extensive experience in general and targeted fauna surveys using a diverse range of survey techniques. Ryan has undertaken many flora and fauna surveys on the NSW south coast-southern tablelands and in the Australian Alps- and in other parts of Australia including in the Northern Territory.

Ryan is an accredited Biobanking (BBAM)- Framework for Biodiversity Assessment (FBA) and Biodiversity Assessment Method (BAM) assessor and has undertaken may surveys using BBAM-BAM and DPIE Vegetation Survey Standard or very similar methodologies. Ryan project managed ELAs contributions to the Full-floristic Vegetation Survey and Condition Assessment for the Southeast Highlands and Australian Alps of the Upper Murrumbidgee Catchment and South-east Corner Biometric Benchmark projects which involved the collection of more than 250 plots.

Ryan has particular ecological expertise in the NSW southern tablelands and Alps- gained from 15 years of survey and assessment across the Alps- including many assessments within the Charlotte Pass- Thredbo and Perisher Ski Resorts- and assessments on the Monaro including around Jindabyne.

Ryan has undertaken assessments in the region for a broad range of clients including NSW NPWS, Local Land Services, Biodiversity Conservation Trust, Kosciuszko Thredbo, Vail Resorts and Charlotte Pass Ski Resort.

RELEVANT PROJECT EXPERIENCE

Monaro and Werriwa Snow Gum Woodland and Grasslands Conservation Tender Monaro Grasslands Conservation Tender Kosi Walk Realignment Review of Environmental Factors Diggings Campground Upgrade Review of Environmental Factors Mount Perisher Chairlift Biodiversity Development Assessment Report Merritts Gondola Biodiversity Development Assessment Report Corin Forest Ski Slope Assessment Montane Peatlands Strategic Action Plan Perisher Guthega Skink Targeted Surveys Numerous Mountain Bike Ecological Assessments at Thredbo Leichardt Chairlift Ecological Assessment Thredbo Masterplan Ecological Assessment Guthega Quad Chair Flora and Fauna Assessment Thredbo Chairlift Constraints Analysis Friday Flat Ecological Assessment Sponars Traverse Flora and Fauna Assessment Lobs Hole Review of Environmental Factors Lake Wallace Flora and Fauna Assessment for Cooma Monaro Shire at Nimmitabel Numerous Impact Assessments in alpine and sub-alpine environments for OEH- Vail- Kosciuszko-Thredbo and Charlotte Pass Ski Resorts Boco Rock Wind Farm Ecological Assessment and Offsets Analysis South-east Highlands and Australian Alps of the Upper Murrumbidgee Catchment Full Floristic Survey and Condition Assessment South-east Corner Biometric Benchmark Project Queanbeyan Biodiversity Study Mount Jerrabomberra Ecological Assessment Eurobodalla Bio-certification Project Jervis Bay Biodiversity Assessment Broulee and South Moruya Biocertification Project North Moruya Biodiversity Study Eurobodalla Vegetation Mapping Validation Eurobodalla Biodiversity Study for future Urban Expansion Lands Merimbula STP Upgrade Terrestrial Ecological Assessment Cobowra LALC Lands Biobanking Assessment Upper Lachlan Shire Biodiversity Planning Framework Parkes- Cabonne- Bland- Upper Lachlan and Temora Shires Biodiversity Assessment and NRM Projects Old Comma Road deviation Species Impact Statement Flora and Fauna Assessment Edwin Lane Parkway Extension Ecological Studies – Proposed Googong township Tarrawonga Biobanking Assessment – Boggabri Katherine to Gove Pipeline – Mitchell Ranges fauna surveys Darwin regional flora and fauna survey RAAF Darwin- defence establishment Berrimah and Shoal Bay receiving station.

Appendix F - Biodiversity credit report



Proposal Details

Assessment Id	Proposal Name	BAM data last updated *
00033997/BAAS17061/22/00033998	Cruiser Beginner Mountain Bike Trail and Parks	16/06/2022
Assessor Name	Assessor Number	BAM Data version *
Ryan Smithers	BAAS17061	54
Proponent Name(s)	Report Created	BAM Case Status
	08/07/2022	Finalised
Assessment Revision	Assessment Type	Date Finalised
0	Part 4 Developments (Small Area)	08/07/2022
BOS entry trigger	* Disclaimer: BAM data last updated may indicate either complete or	
BOS Threshold: Biodiversity Values Map	calculator database. BAM calculator database may not be completely	y aligned with Bionet.

Potential Serious and Irreversible Impacts

Name of threatened ecological community	Listing status	Name of Plant Community Type/ID	
Nil			
Species			
Nil			

Additional Information for Approval

PCT Outside Ibra Added

None added

PCTs With Customized Benchmarks

Assessment Id



РСТ		
No Changes		

Predicted Threatened Species Not On Site

Name

No Changes

Ecosystem Credit Summary (Number and class of biodiversity credits to be retired)

Name of Plant Community Type/ID	Name of threatened ecological community	Area of impact	HBT Cr	No HBT Cr	Total credits to be retired
645-Alpine Snow Gum shrubby open woodland at high altitudes in Kosciuszko NP, Australian Alps Bioregion	Not a TEC	0.1	0	2	2.00

645-Alpine Snow Gum	Like-for-like credit retire	ement options				
shrubby open woodland at high altitudes in Kosciuszko	Class	Trading group	Zone	HBT	Credits	IBRA region
NP, Australian Alps Bioregion	Subalpine Woodlands This includes PCT's: 644, 645, 650, 677, 679, 952, 1190, 1191, 1196, 1199	Subalpine Woodlands <50%	645_Good	No	1	Snowy Mountains,Bondo, Monaro, Murrumbateman, Snowy Mountains and South East Coastal Ranges. or Any IBRA subregion that is within 100 kilometers of the outer edge of the impacted site.
	Subalpine Woodlands This includes PCT's: 644, 645, 650, 677, 679, 952, 1190, 1191, 1196, 1199	Subalpine Woodlands <50%	645_Poor	No	1	Snowy Mountains,Bondo, Monaro, Murrumbateman, Snowy Mountains and South East Coastal Ranges. or Any IBRA subregion that is within 100 kilometers of the outer edge of the impacted site.

Assessment Id



shrubby open woodland at high altitudes in Kosciuszko	Variation options					
	Formation	Trading group	Zone	HBT	Credits	IBRA region
	Grassy Woodlands	Tier 4 or higher threat status	645_Good	No	1	IBRA Region: Australian Alps, or Any IBRA subregion that is within 100 kilometers of the outer edge of the impacted site.
	Grassy Woodlands	Tier 4 or higher threat status	645_Poor	No	1	IBRA Region: Australian Alps, or Any IBRA subregion that is within 100 kilometers of the outer edge of the impacted site.

Species Credit Summary

Species	Vegetation Zone/s	Area / Count	Credits
Cyclodomorphus praealtus / Alpine She-oak Skink	645_Good, 645_Poor	0.1	2.00
Mastacomys fuscus / Broad-toothed Rat	645_Good, 645_Poor	0.1	2.00

Credit Retirement Options Like-for

Like-for-like options

Cyclodomorphus praealtus / Alpine She-oak Skink	Spp		IBRA region			
	Cyclodomorphus praealt	Any in NSW				
	Variation options					
	Kingdom	Any species wi higher categor under Part 4 of shown below	y of listing	IBRA region		



	Fauna	Endangered		Snowy Mountains, Bondo, Monaro, Murrumbateman, Snowy Mountains and South East Coastal Ranges. or Any IBRA subregion that is within 100 kilometers of the outer edge of the impacted site.			
Mastacomys fuscus/ Broad-toothed Rat	Spp	Spp		IBRA region			
	Mastacomys fuscus/Broad-toothed Rat	oothed Rat					
	Variation options	Variation options					
	Kingdom	Any species with same or higher category of listing under Part 4 of the BC Act shown below		IBRA region			
	Fauna	Vulnerable		Snowy Mountains, Bondo, Monaro, Murrumbateman, Snowy Mountains and South East Coastal Ranges. or Any IBRA subregion that is within 100 kilometers of the outer edge of the impacted site.			

Assessment Id





1300 646 131 www.ecoaus.com.au